



#### Available Water Determinations (AWD)

NSW Department of Planning, Industry and Environment – Water | Deep Singh

August 2019

#### How is an AWD made?

#### Government assumes an extremely dry outlook

• Low risk – 99%

#### Requirements codified in Water Sharing Plan

- Priority of access to water (towns, domestic, stock, ...)
- End of system flow requirements
- Planned Environmental allowances

#### Annual accounting (July - June)



## **Step 1: Assess the supply**

- Water in storage
- Inflows near certain to eventuate
- Water in transit that can be reregulated
- IVT
- Snowy





# Step 2: Assess existing commitments

#### Essential / Fixed Requirements

- Existing allocation
- Environmental Water Accounts

#### System Losses

- Evaporation
- Transmission
- Operational
- ➤ 2<sup>nd</sup> year reserves





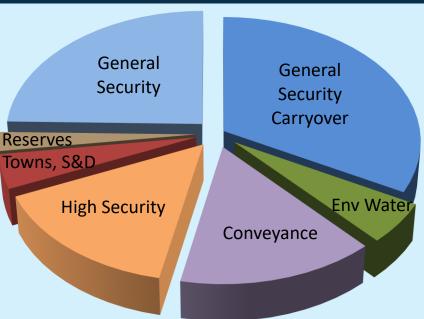
#### **Step 3: Assess for AWD**





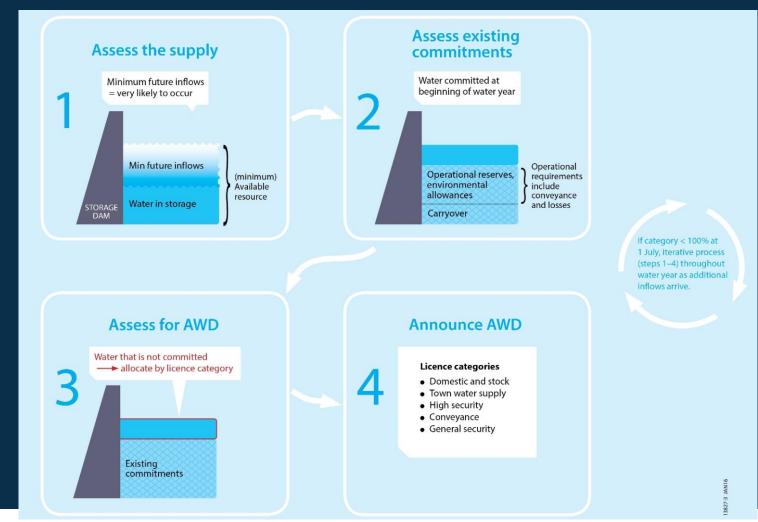
#### **Step 4: Announce AWD**







#### How is an AWD made?





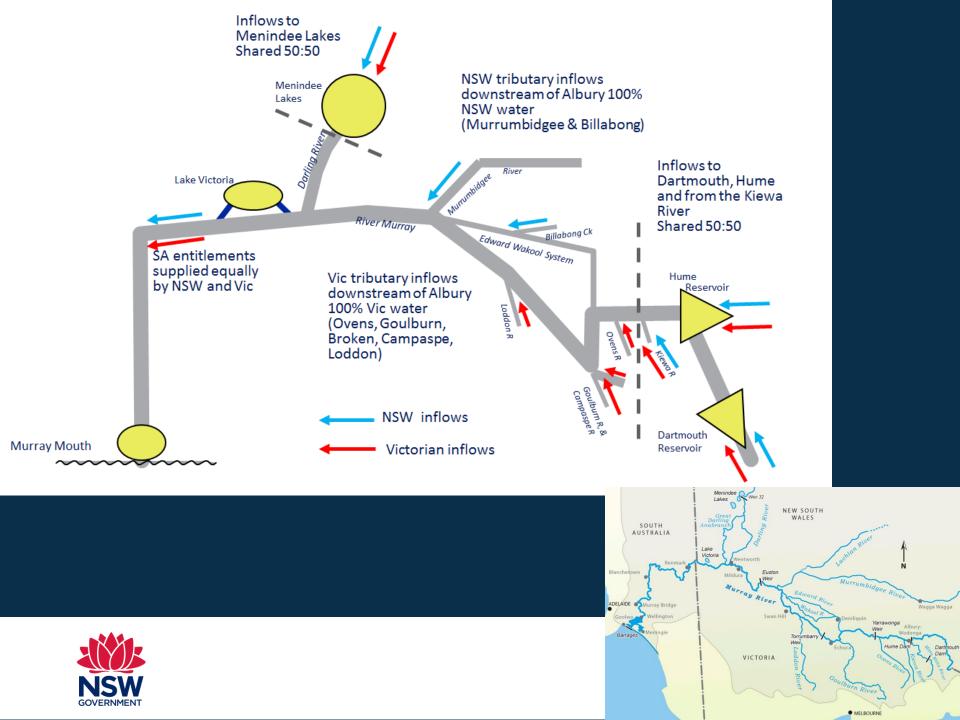
#### **AWDs in the NSW Murray**

• Shared system between NSW, Victoria and SA.

• NSW and Victoria share the headwater storages and supply SA.

 Sharing arrangement governed by the Murray Darling Basin Agreement.

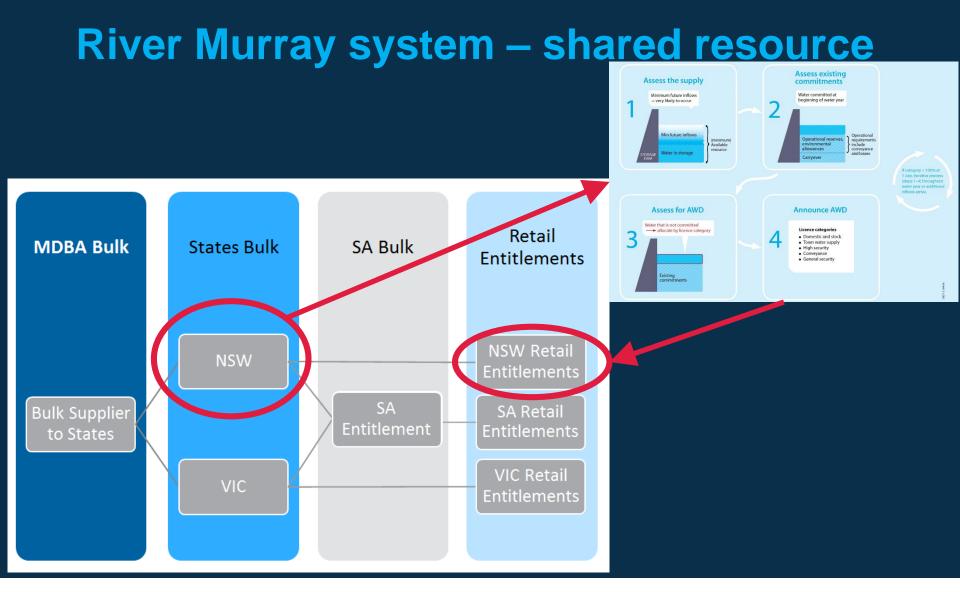




# **AWDs in the NSW Murray**

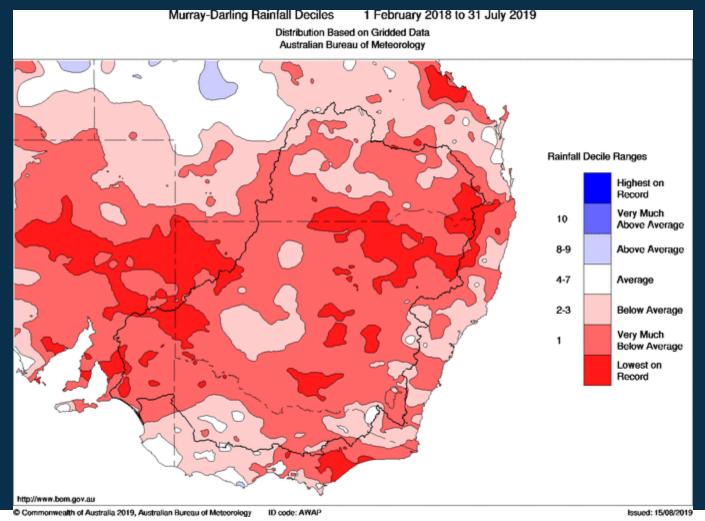
- Shared system between NSW, Victoria and SA.
- NSW and Victoria share the headwater storages and supply SA.
- Sharing arrangement governed by the Murray Darling Basin Agreement.
- Menindee is a shared resource if it is above 480/640 GL trigger level.
- Inflows upstream of Albury shared between NSW and Vic.
- Inflows downstream of Albury belong to generating state.
- Inflows from the Lower Darling are shared when Menindee is a shared resource, otherwise they are NSW inflows.





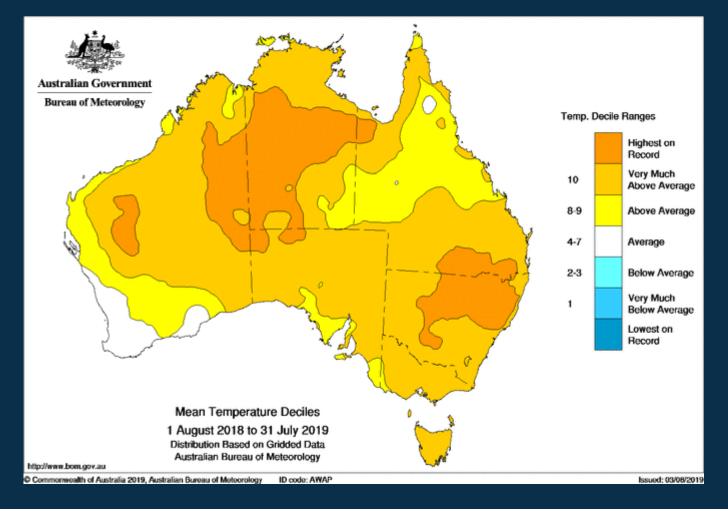


#### **Climate Conditions**





#### **Climate Conditions**



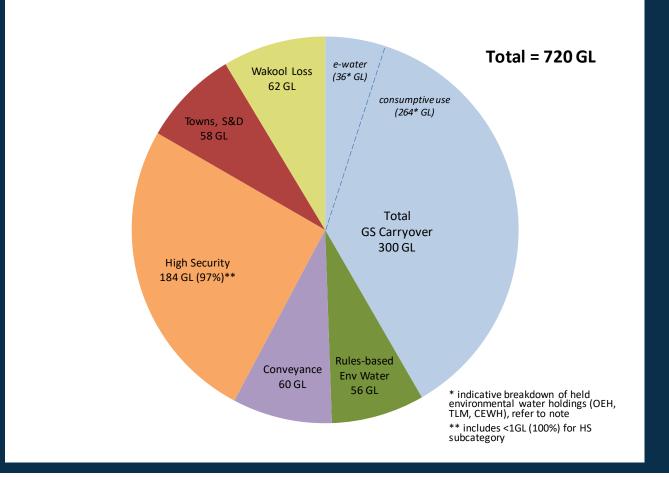


## **Allocation Summary**

2019-20	High Security	General Security	Average Carryover	Drought Stage
Murray	97%	0%	18%	Stage 2
Lower Darling	30%	0%	19%	Stage 4

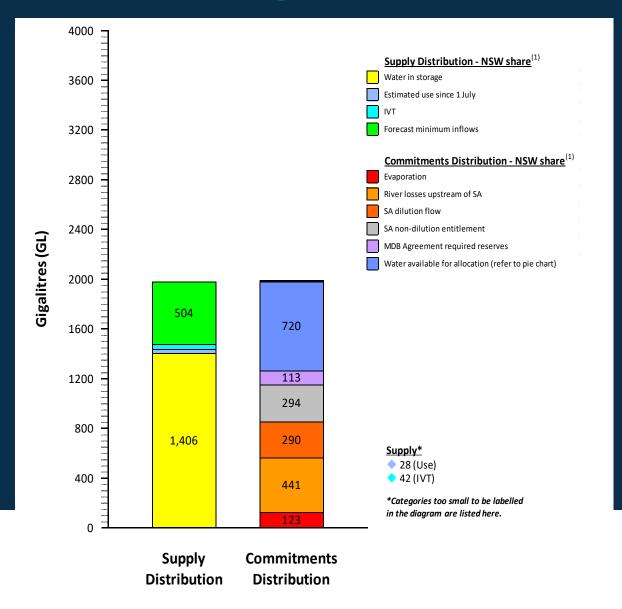


#### **Resource Distribution (Aug 2019)**

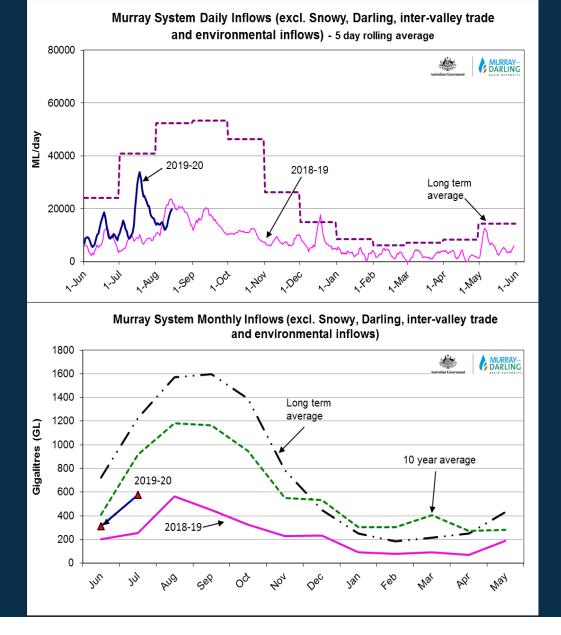




#### Water Balance August 2019









# **Comparison to Aug 2018**

Item	Mid Aug 2018 (GL)	Mid Aug 2019 (GL)	Comments
NSW share of total resources	960	720	Continuation of dry
less			conditions. Lower mainly due to lower carryover.
Carryover	520	300	Lower carryover
Environmental	101	56	Primarily RMIF
Towns, Stock, Domestic			Broken Hill pipeline
	54	58	entitlement added.
Conveyance	60	60	Similar.
Wakool Loss			Higher due to June/July
	40	62	inflows.
High Security	185	184	Similar.
General Security			Same. Zero due to lack of
	0	0	resource.



# Allocation Outlook (from Aug 19)

Historical Inflow Scenario	1 Oct 2019	1 Feb 2020	
99 chances in 100 (extreme) (99%)	# 0	0	
9 chances in 10 (very dry) (90%	) 0	0	
3 chances in 4 (dry) (75%	) 0^	9	
1 chance in 2 (mean) (50%	) 8	30*	

Note 1: Estimated values indicative only, not guaranteed and subject to change based on actual events unfolding.

Note 2: Statistical values reflect NSW share of inflows, not whole of system inflows.

Note 3: Multi-history modelling using all years. Assumes 99% inflow conditions through 2019-20 and GS carryover of 18%.

# Extreme dry baseline additionally includes Murrumbidgee end of system flows.

^ By October, under dry (75th percentile) inflow conditions, Conveyance allocation is likely to be about 110 GL.

\* Barmah-Millewa Allowance payback commences.



#### **NSW Murray Valley Outlook**

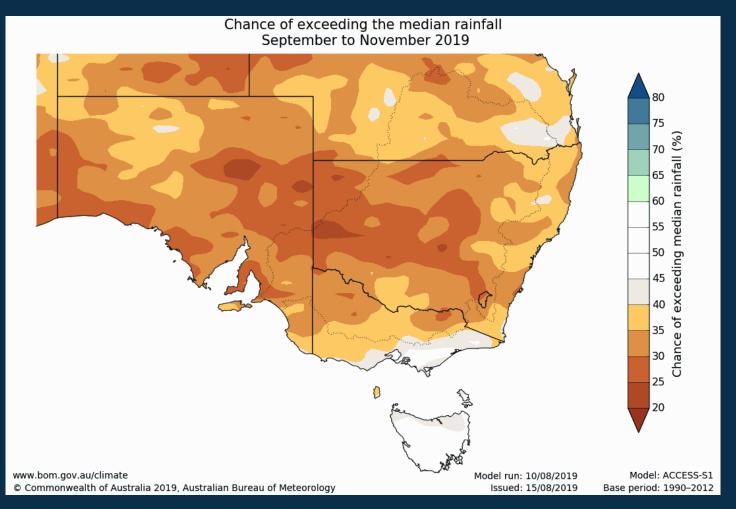
#### as at 15 August 2019

	1-Oct-19						1-Feb-20		
Allocation		Probability		igalitre		Probability		Allocation	
			-	3500	-				
					***				
			1010						
			_	3000	_				
			1010		+884				
			-	2500	-				
			~~~		***				
			-	2000	-				
			0000		200	50%		30% GS Alloc.	
			-	1500	_				
						75%		9% GS Alloc.	
8% GS Alloc.		50%							
			~~~		••••				
0% GS Alloc.		75%	1010			90%		0% GS Alloc.	
			-	1000	-				
0% GS Alloc.		90%			****				
0% GS Alloc.		99%	~~~		****	99%		0% GS Alloc.	oc of 15 Aug 2010
0% GS Alloc.		99%				99%		0% GS Alloc.	as at 15 Aug 2019
Carryover				500				Carryover	
				500					
Conveyance								Conveyance	
Environmental								Environmental	
HS TW, S&D			ONDX		2000			HS TW, S&D	
100, 380			-	0	-			140, 500	



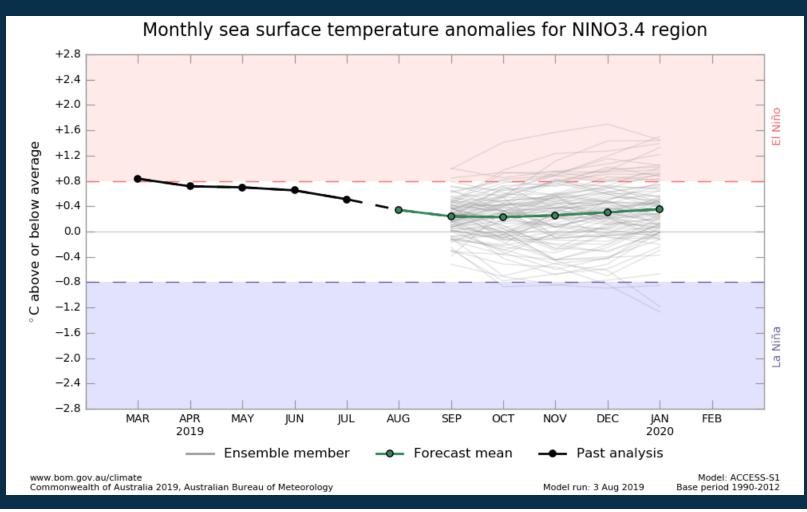
This figure provides indicative improvements in general security allocations for two forecast snapshots, 1 October 2019 and 1 February 2020. The allocation improvements are indicative only, and do not constitute guaranteed allocations. As of 15 August 2019, General Security allocation is at 0 per cent, and under 99% inflow conditions, will remain the same for the rest of the water year.

#### Climate Outlook – Sep to Nov 19







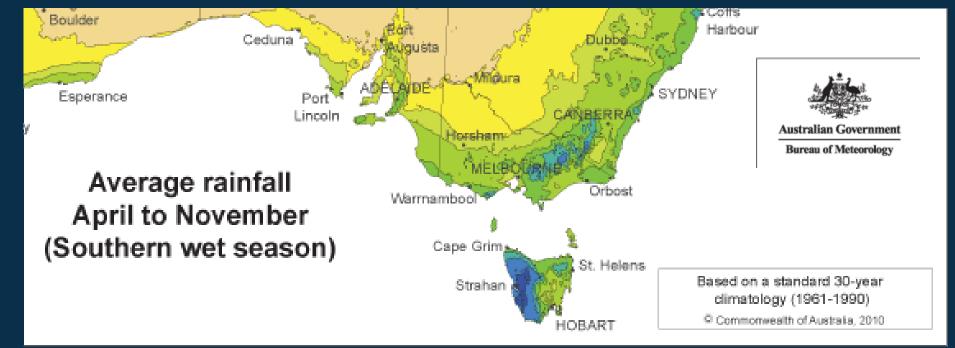




## IOD

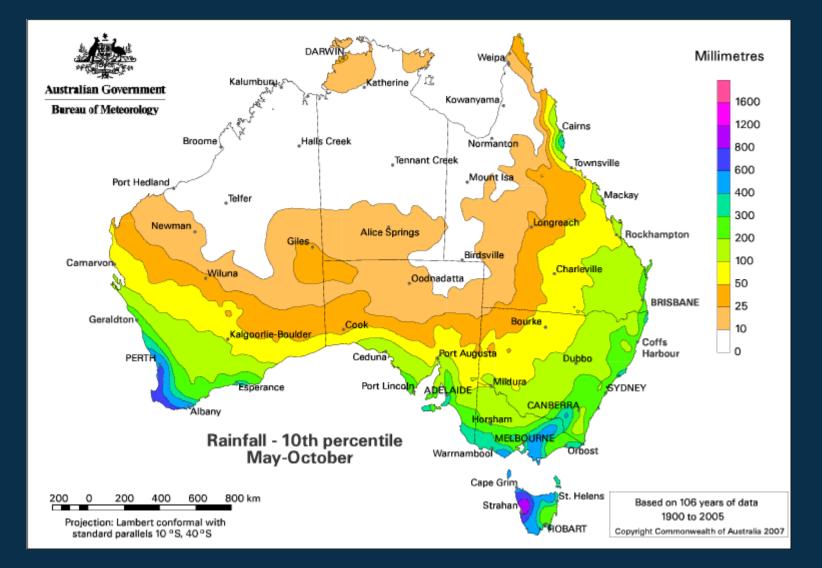
Monthly sea surface temperature anomalies for IOD region +2.0 Positive IOD +1.6+1.2 +0.8 IOD index (°C) +0.4 0.0 -0.4 -0.8 Negative IOD -1.2 -1.6-2.0 APR JUL AUG OCT DEC MAR MAY JUN SEP NOV JAN FEB 2019 2020 Ensemble member - Forecast mean Past analysis ---www.bom.gov.au/climate Model: ACCESS-S1 Commonwealth of Australia 2019, Australian Bureau of Meteorology Model run: 3 Aug 2019 Base period 1990-2012







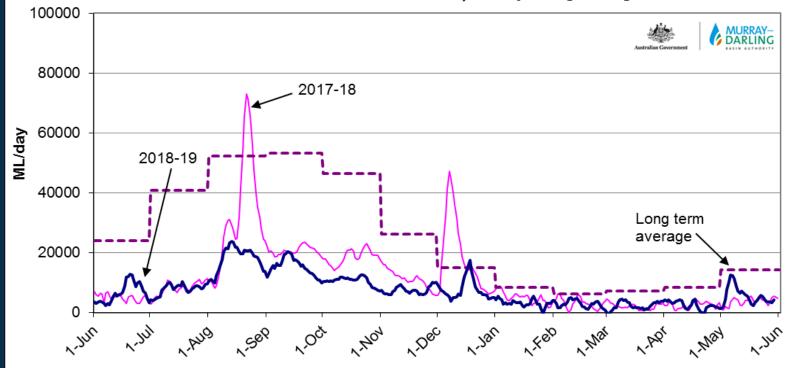




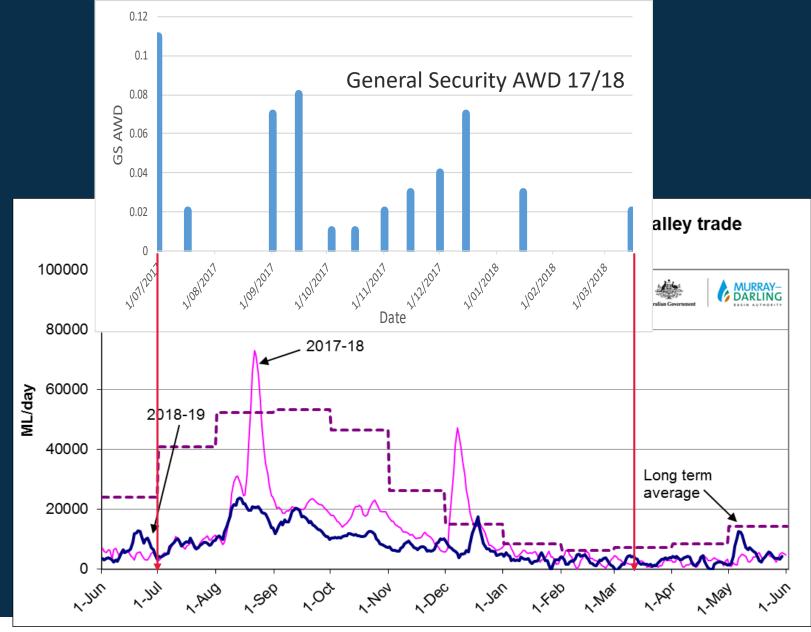


#### 2017/18 and 2018/19 RMS Inflows

Murray System Daily Inflows (excl. Snowy, Darling, inter-valley trade and environmental inflows) - 5 day rolling average







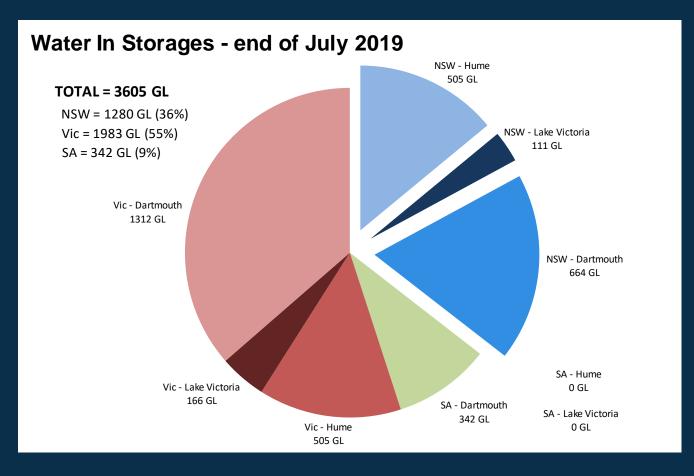


#### Water Availability since 2016

Year	Usage (GL)	AWD + CO (GL)	Trade Out (GL)	C/O Forward (GL)
2015/16	860	1330	- 20	450
2016/17	1370	2400	210	730
2017/18	1540	2050	- 80	520
2018/19	695	950	- 85	300



#### **Bulk Sharing**





#### **Entitlement Volumes (Approximate)**

# NSW Murray ~ 2250 GL\* Victoria ~ 1600 GL SA ~ 750 GL

Approximate values from

https://www.mdba.gov.au/managing-water/water-markets-trade/water-markets-product-information

\*Excluding supplementary entitlement



# Thank you

#### Water Allocation Statements

https://www.industry.nsw.gov.au/water

#### MDBA Weekly Report https://www.mdba.gov.au/river-information/weekly-reports

#### WaterNSW Weekly Report

https://www.waternsw.com.au/supply/regional-nsw/availability

