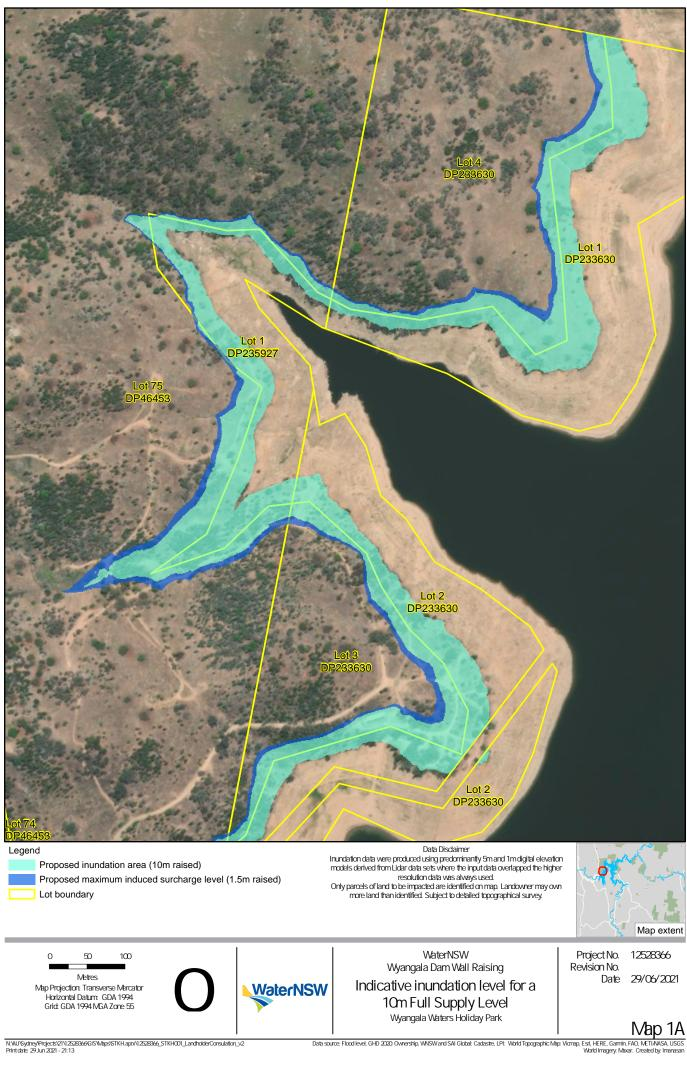
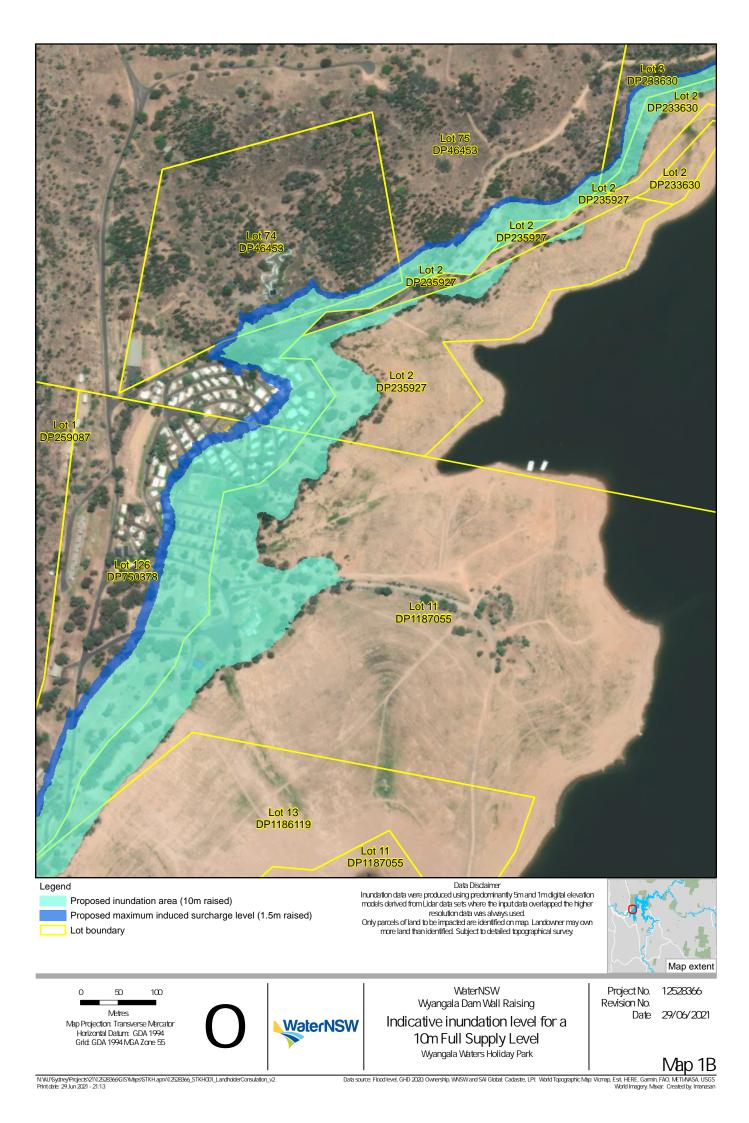
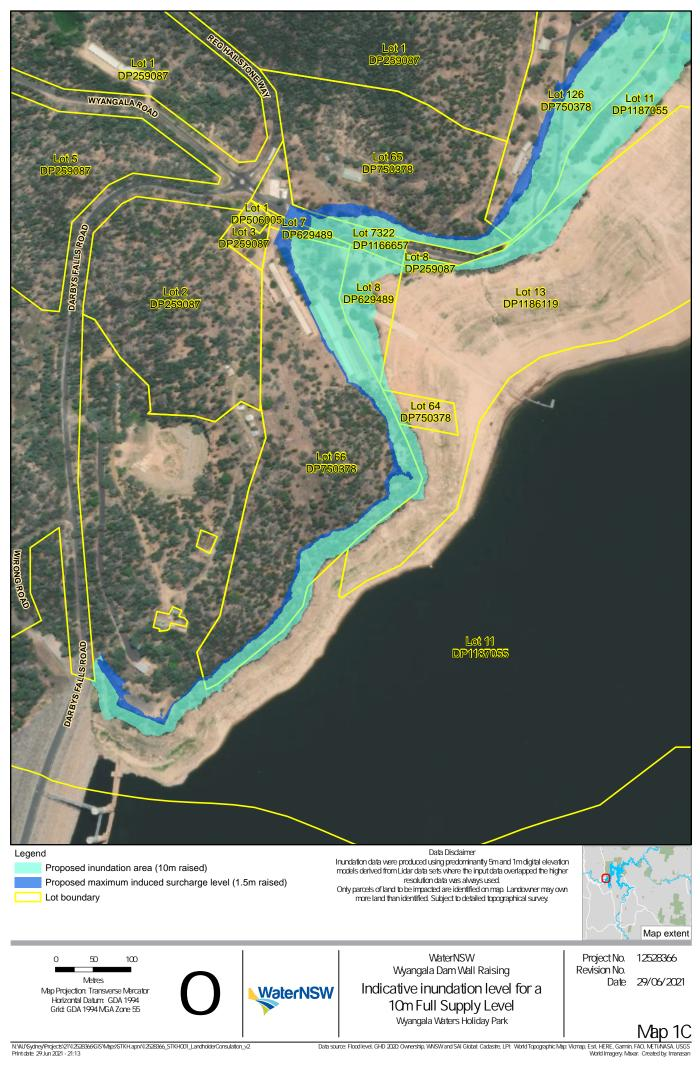


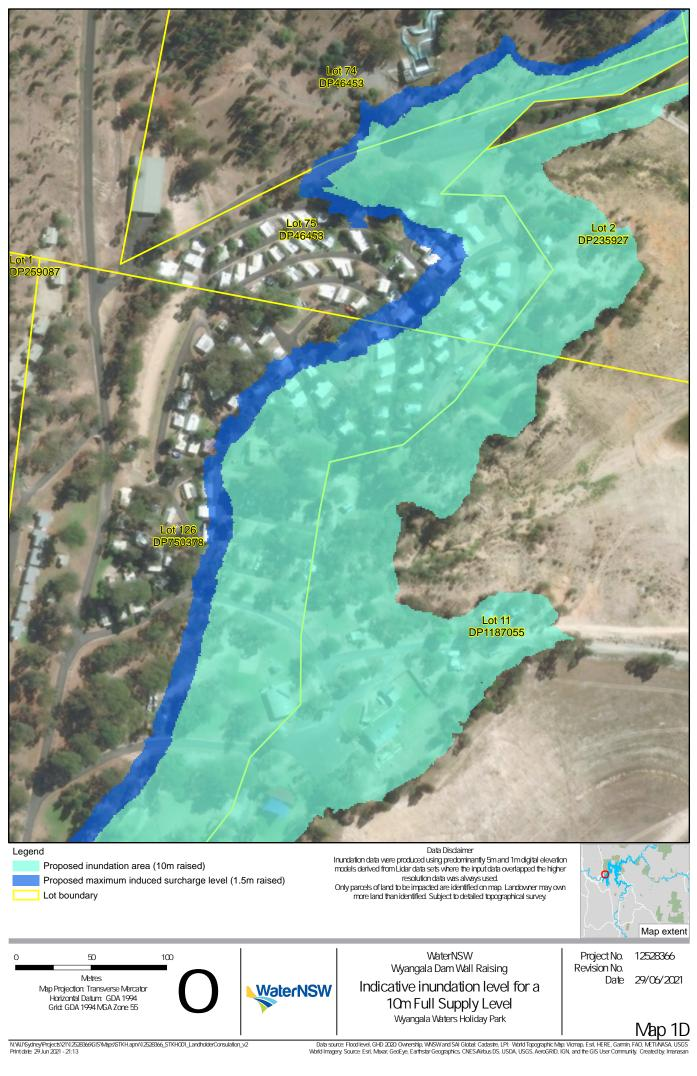
Data source: Flood level, GHD 2020, Ownership, WNSW and SAI Global: Cadaste; LPI: World Topographic Map: Viorrap, Esti, HERE, Garnin, FAO, METIAMASA, USGS World Imagery, Maxar. Created by: Imanasan







N/WU/Sydney/Projects/21/2528366/GIS/Waps/STKH.aprx1/2528366_STKH001_LandholderConsulation_v2 Print date: 29 Jun 2021 - 21:13



N-WU/SydneyPerglects/211/2528366GIS/Weps/STKH.apx/12528366_STKH001_LandholderConsulation_v2 Print date: 29 Jun 2021 - 21:13